ROSCANGOLD

NEWS RELEASE

Roscan Gold Intersects 2.04 gpt gold over 25m, 3.85 gpt over 11m and 5.93 gpt gold over 6m at Kandiole North

Confirms gold mineralization envelope remaining open at depth, within the regional mineralized structure

Toronto, Ontario. – February 8th, 2022 – Roscan Gold Corporation ("Roscan" or the "Company") (TSX-V: ROS; FSE:2OJ; OTCQB:RCGCF) is pleased to announce the positive drill results at Kandiole North ("KN1"). The mineralized envelope is expanding in size (Figure 2) as the Q4 drilling campaign demonstrated the gold mineralization extends both vertically and laterally. The Reverse Circulation ("RC") drilling program has improved the continuity, consistency, and the knowledge of the geometry of the gold bearing zones. The gold mineralization is now down to 275m depth, and it is open toward North-South and East directions (Figure 3 and Figure 4).

The main mineralized corridor in KN1 trends is N020 with steep easterly dips over more than 1.5 km punctuated with several artisanal work pits. There is a secondary perpendicular mineralized strike steeply north dipping and forming the enlargements at North and South of the RC drilling zone. The broader geochemical anomalies (Figure 1) indicate a strong potential to extend the KN1 gold mineralization.

Drilling Highlights:

Kandiole North RC Holes

- 2.04 gpt gold over 25m from drill hole <u>RCKan21-0032</u> from 100m
 - Including 11.28 gpt gold over 2m from 106m
- **2.92 gpt gold over 7m** from drill hole <u>RCKAN21-0018</u> from 17m
 - Including 8.78 gpt gold over 2m from 22m
 - 3.85 gpt gold over 11m from 28m
 - Including 24.89 gpt gold over 1m from 31m
- **1.74 gpt gold over 12m** from drill hole <u>RCKAN21-0026</u> from 98m
 - Including 10.9 gpt gold over 1m from 103m
 - 1.24 gpt gold over 9m from 128m
 - Including 5.32 gpt gold over 1m from 129 m
- 2.57 gpt gold over 7m from hole <u>RCKan21-0037</u> from 27m
 - Including 12.84 gpt gold over 1 m from 32m

1.3 gpt gold over 17m from 40m

- Including 4.79 gpt gold over 1m from 41m
- Including 4.27 gpt gold over 1m from 51m

1.27 gpt gold over 6m from 78m

- Including 4.16 gpt gold over 1m from 83m
- **1.5 gpt gold over 11m** from drill hole <u>RCKAN21-0029</u> from 21m
 - Including 3.31 gpt over 1m from 29m
- 1.12 gpt over 10m from drill hole <u>RCKan21-0038</u> from 28m
 - Including 4.69 gpt gold over 1m from 32m
 - 2.21 gpt gold over 7m from 40m
 - Including 6.72 gpt golf over 1m from 40m
 - 1.47 gpt gold over 9m from 62m
 - Including 5.49 gpt gold over 1m from 68m
 - 1.32 gpt gold over 11m from 75m
 - Including 3.80 gpt golf over 1m from 82m
 - 5.93 gpt gold over 6m from 92m
 - Including 15.54 gpt gold over 2m from 94m
 - 1.42 gpt gold over 5m from drill hole <u>RCKAN21-0020</u> from 23m
 - Including 5.52 gpt gold over 1m from 23m
 - 1.97 gpt gold over 6m from drill m from hole from 88m
 - Including 6.75 gpt gold over 1m from 91m

Notes: 1: True width yet to be determined; 2: Table 1 – Assay Highlights, 3: 0.5gpt used as cut-off with 2m internal dilution, 4: No top-cut.

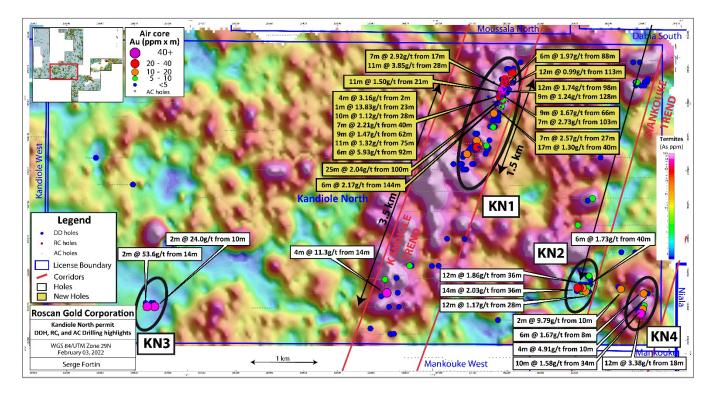
Nana Sangmuah, President and CEO, stated, "Kandiole North has been returning some great results and shaping up to be another key target to contribute ounces for our maiden resource estimate. The detailed drilling in KN1 spanning a 675m strike length and 275 m depth remains open for further expansion along strike and at depth. Numerous holes ended in mineralization clearly showing the potential at depth.

There are multiple targets including KN2, KN3 and KN4 within broader arsenic geochemical anomalies that require further follow up and have the potential to significantly expand the Kandiole North footprint.

We are optimistic that these targets within 15 km from our flagship Mankouke South asset would provide incremental feed towards a standalone hub and spoke production scenario at the Kandiole project".

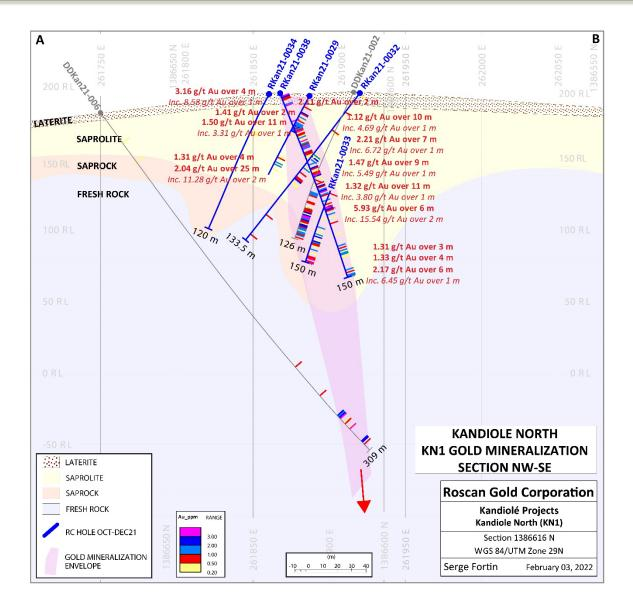
From the recent multielement analysis of the termite mount samples, arsenic-antimony-bismuth pathfinders highlight the Kandiole corridor and its potential to expand KN1 gold mineralization along this geochemical signature.

We note significant pathfinder arsenic anomalies that have been identified on the broader Kandiole land package and the success achieved to date in confirming gold mineralization along such arsenic footprint in the KN1 structure bodes well for future drilling on these yet to be tested targets. (please refer to Figure 1).



262000 E 262100 E 261600 E 261700 E 261800 E 262200 E 261900 262300 E 1387400 N 1387400 N 1387300 N 1387300 N 0 RCKan21-0021 1387200 N 1.98 g/t Au over 3 m 1387200 N RCKan21-0017 2.45 g/t Au over 3 m 1.67 g/t Au over 5 m 1387100 N 1.10 g/t Au over 7 m 1387100 N 2.13 g/t Au over 3 m RCKan21-0018 1387000 N 2.92 g/t Au over 7 m 1387000 N Inc. 8.78 g/t Au over 2 m 3.85 g/t Au over 11 m RCKan21-0024 1.00 g/t Au over 4 m RCKan21-0029 1.14 g/t Au over 2 m 1386900 N 1.41 g/t Au over 2 m 1386900 N RCKan21-0023 1.50 g/t Au over 11 m 1.07 g/t Au over 2 m RCKan21-0028 RCKan21-0027 1.67 g/t Au over 9 m **1.99 g/t Au over 12 m** 1386800 N 1386800 N 1.53 g/t Au over 3 m RCKan21-0019 2.73 g/t Au over 7 m Inc. 6.90 g/t Au over 2 m 1.05 g/t Au over 9 m SECTION 2 RCKan21-0020 RCKan21-0038 'n 1.42 g/t Au over 5 m 1386700 N 1386700 N 3.16 g/t Au over 4 m . She 1.35 g/t Au over 2 m 2.11 g/t Au over 2 m 1.97 g/t Au over 6 m 1.12 g/t Au over 10 m 0 6 2.21 g/t Au over 7 m 1.31 g/t Au over 5 m 1386600 N 1.32 g/t Au over 9 m 1.32 g/t Au over 11 m RCKan21-0026 0 000 1386600 N 1.74 g/t Au over 12 m SECTION 1 5.93 g/t Au over 6 m 4.35 g/t Au over 2 m Inc. 15.54 g/t Au over 2 m 1.48 g/t Au over 3 m 1.48 g/t Au over 9 m 1386500 N 1386500 NRCKan21-0033 . 1.31 g/t Au over 3 m RCKan21-0032 1.33 g/t Au over 4 m 1.31 g/t Au over 4 m 2.17 g/t Au over 6 m 2.04 g/t Au over 25 m Inc. 11.28 g/t Au over 2 m 1386400 N 1386400 N RCKan21-0037 180m RCKan21-0015 2.57 g/t Au over 7 m 1.30 g/t Au over 17 m 1.03 g/t Au over 2 m 1.27 g/t Au over 6 m 1386300 N 1386300 N KANDIOLE NORTH KN1 GOLD MINERALIZATION 0 DRILLING PLAN 1386200 N AIR CORE INTERCEPT > 0.3 g/t Ċ C Gold Mineralization envelope from 3 D Leapfrog wireframe projected to the surface 1386100 N Artisanal Gold Pit 0 Elevation 1386000 N (m) -20 0 20 40 60 80 AIR CORE HOLES 0 ۲ ۲ WGS84 ZONE 29N DDH-RC HOLES PREVIOUS 700 E CAMPAIGNS 261800 261900 ₿8**®**00 № 8 RC HOLES OCT-DEC 2021 5 2

4



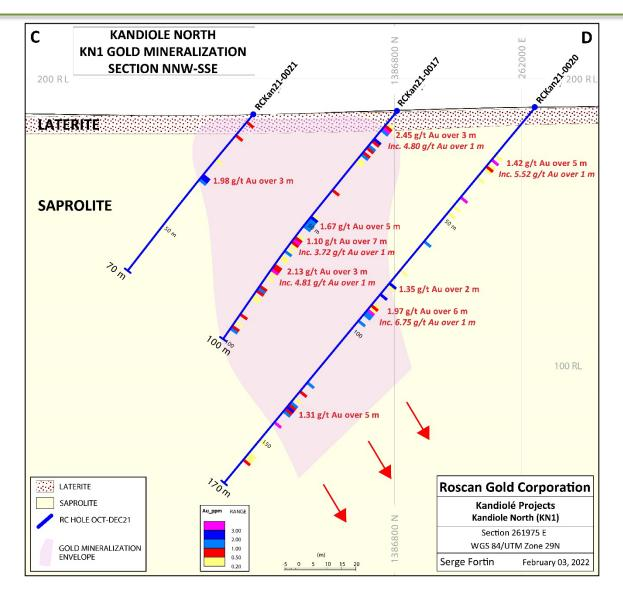


Figure 4: Cross Section C-D at Kandiole North Depicting the Depth Potential

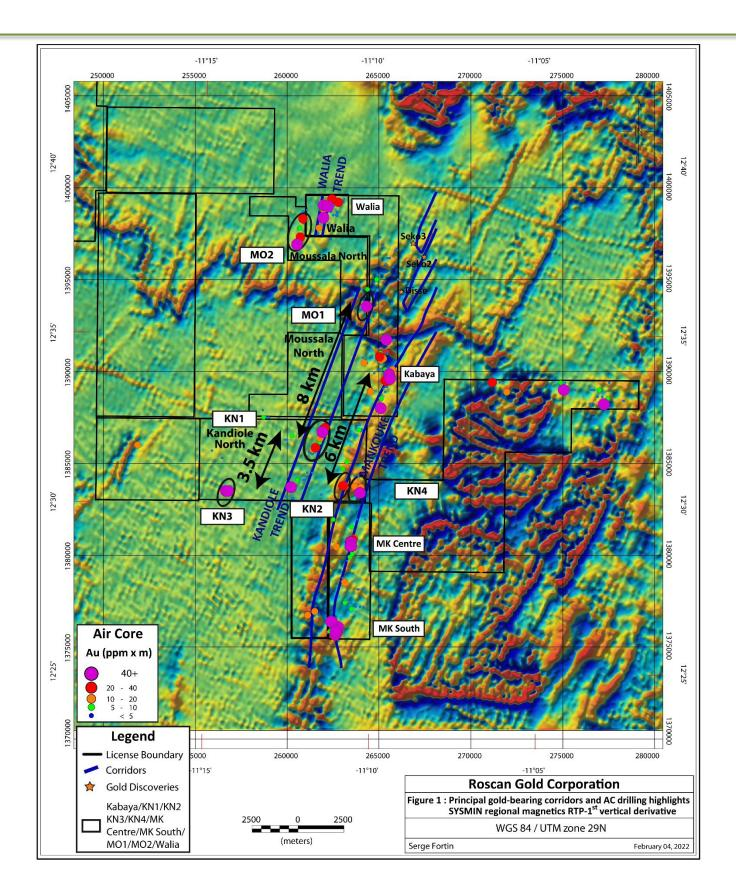
The KN1 drilling campaign continues to provide very good grades and increases the dimensions of the mineralized envelope, which should be captured in the upcoming maiden resources.

The deep saprolite displays a narrow structural feature and interpreted as trans-tension NE-SW quartz veins within a NE-SW shear corridor developing some perpendicular extension veining (enlargement gold envelope). The host rock is clastic sediment from fine grain shale to coarser greywacke strongly weathered and the quartz veining gold bearing system is associated with disseminated pyrite and arsenopyrite.

There are other gold occurrences (KN2 and KN4) at the southeast of the permit which clearly require additional follow up drilling on the Siribaya-Mankouke-Seko major structural corridor, which carries several gold deposits.

As previously reported, these targets delivered some significant intercepts as **1.86 gpt gold over 12m**, **2.03 gpt gold over 14m**, **3.38 gpt gold over 12m**, **1.58 gpt gold over 10m** from the regional exploration Air core holes. See Figure 2a: Plan View showing high grades at Kandiole North with Strike Length 2km. <u>https://roscan.ca/investors/news-releases/roscan-gold-continues-to-expand-and-upgrade-the-kandiole-north-discovery-with-a-2-000m-strike-length-and-92m-depth-that-remains/</u>.

The KN1 gold mineralization trend appears to be in the same regional structure as Moussala (MO1) gold mineralization (Figures 5). There are still several other auriferous occurrences in the Kandiole North permits to develop, all located in the major Siribaya-Mankouke-Seko regional structure.



<u>Geology</u>

The gold mineralization at Kandiole North is located approximately 20km east of the Fekola mine (B2Gold Corp.), but also along a prospective NE-SW structural corridor parallel to the main corridor Siribaya-Mankouke-Seko. Gold mineralization in Kandiole North occurs within the metasediments of the Kofi formation.

Drilling and Analytical Protocol

Roscan uses Geodrill Reverse Circulation (RC) to drill until maximum 170m to reach the target. The samples have sent for preparation to the ALS Laboratories in Bamako, Mali and assayed at their analytical facilities to Ouagadougou for 1 kg Bottle Roll with atomic absorption finish including tail analysis for results more than 0.05ppm. Roscan applied industry-standard QA/QC procedures to the program using reference materials, blanks, standards, and duplicates.

Hole ID	From (m)	To (m)	Interval (m)	gpt Au	Comment
RCKan21-0015	19	20	1	0.57	Saprolite
	25	26	1	1.79	Saprolite
	41	42	1	0.63	Saprolite
	77	78	1	0.50	Saprolite
	115	117	2	1.03	Saprolite
	139	141	2	0.57	Saprolite
	146	147	1	1.19	Saprolite
RCKan21-0016	6	7	1	1.72	Laterite
	14	15	1	0.54	Saprolite
	56	57	1	3.80	Saprolite
	60	64	4	0.51	Saprolite
	71	72	1	0.62	Saprolite
	76	82	6	0.51	Saprolite
	86	87	1	0.55	Saprolite
	91	92	1	2.29	Saprolite
	96	100	4	0.61	Saprolite
RCKan21-0017	6	9	3	2.45	Laterite
including	7	8	1	4.80	Laterite
	12	20	8	0.82	Saprolite
	35	36	1	0.51	Saprolite
	47	52	5	1.67	Saprolite
	56	63	7	1.10	Saprolite
including	57	58	1	3.72	Saprolite
	68	71	3	2.13	Saprolite
including	70	71	1	4.81	Saprolite
	77	80	3	0.78	Saprolite
	89	90	1	0.88	Saprolite
	94	96	2	0.80	Saprolite

Hole ID	From (m)	To (m)	Interval (m)	gpt Au	Comment
RCKan21-0027	32	33	1	0.56	Saprolite
	43	44	1	0.54	Saprolite
	60	62	2	0.63	Saprolite
	110	111	1	0.56	Saprolite
	113	125	12	0.99	Saprolite
	132	133	1	0.62	Saprolite
	149	150	1	0.58	Saprolite
RCKan21-0028	66	75	9	1.67	Saprolite
including	68	69	1	5.76	Saprolite
mendaning	97	100	3	1.53	Saprolite
including	98	99	1	3.51	Saprolite
menanty	103	110	7	2.73	Saprolite
including	105	107	2	6.90	Saprolite
mendaning	127	128	1	0.58	Saprock
	130	131	1	0.55	Saprock
RCKan21-0029	9	101	1	0.95	Laterite
Nenanzi 0025	14	16	2	1.41	Saprolite
	14	10	1	1.41	Saprolite
	21	32	11	1.50	Saprolite
including	29	30	1	3.31	Saprolite
including	55	56	1	0.54	Saprolite
	59	62	3	0.93	Saprolite
RCKan21-0030	23	24	1	0.95	Saprolite
RCRanz1-0050	25 46	24 48	2	0.83	Saprolite
	62	40 65	3	0.60	Saprolite
	67	68	1	0.00	Saprolite
	112	113	1	0.87	Saprolite
	112	123	1	0.55	Saprolite
	140	123	1	1.15	Saprolite
RCKan21-0031	23	24	1	0.68	Saprolite
RCKanz1-0051	25 41	24 42	1	0.08	Saprolite
	77	78	1	0.58	Saprolite
	134	137	3	0.58	Saprolite
	154	153	3	0.08	Saprock
	150	163	2	0.65	Saprock
	167	168	1	0.03	Saprock
RCKan21-0032	107	108	1	0.78	Saprolite
RCRaff21-0032	76	77	1	0.57	Saprolite
	86	90	4	1.31	Saprolite
	94	96	2	0.76	Saprolite
	100	125	25	2.04	Saprolite
including	100	123	2	11.28	Saprolite
RCKan21-0033	5	6	1	2.03	Laterite
NCKa1121-0033	53	54	1	0.98	Saprolite
	83	54 84	1	1.74	Saprolite
	85 86	87	1	9.64	Saprolite
	80 90	87 91	1	9.64 0.52	Saprolite
	90 119	120	1	0.52 1.41	'
	119	120	1 3	1.41	Saprolite
	125	128	3 4	1.31	Saprolite
	131		4	1.33	Saprolite
		139			Saprolite
in clustic -	144 149	150 150	6 1	2.17	Saprolite
including	149	150	1	6.45	Saprolite

Hole ID	From (m)	To (m)	Interval (m)	gpt Au	Comment
RCKan21-0036	133	135	2	0.62	Saprock
RCKan21-0037	27	34	7	2.57	Saprolite
including	32	33	1	12.84	Saprolite
	36	37	1	0.86	Saprolite
	40	57	17	1.30	Saprolite
including	41	42	1	4.79	Saprolite
including	51	52	1	4.27	Saprolite
	60	61	1	0.89	Saprolite
	68	69	1	0.90	Saprolite
	78	84	6	1.27	Saprolite
including	83	84	1	4.16	Saprolite
	92	93	1	0.74	Saprolite
RCKan21-0038	2	6	4	3.16	Laterite
including	2	3	1	8.58	Laterite
	9	11	2	2.11	Saprolite
	23	24	1	13.83	Saprolite
	28	38	10	1.12	Saprolite
including	32	33	1	4.69	Saprolite
	40	47	7	2.21	Saprolite
including	40	41	1	6.72	Saprolite
	49	52	3	0.72	Saprolite
	59	60	1	1.06	Saprolite
	62	71	9	1.47	Saprolite
including	68	69	1	5.49	Saprolite
	75	86	11	1.32	Saprolite
including	82	83	1	3.80	Saprolite
	89	90	1	1.22	Saprolite
	92	98	6	5.93	Saprolite
including	94	96	2	15.54	Saprolite
_	100	101	1	1.13	Saprolite
	103	104	1	0.50	Saprolite
	107	108	1	0.73	Saprolite
	125	135	10	0.82	Saprolite
	144	150	6	0.82	Saprolite

Table 1: Drillhole Highlights of Kandiole North (Oct-Dec 2021)

Hole ID	X Collar	Y Collar	Zcolar	Section	AZM	DIP	EOH	Zone
RCKan 21-0015	261907	1386504	197	1386505	340	-50	150	KN1
RCKan 21-0016	262011	1386809	188	1386810	340	-50	120	KN1
RCKan 21-0017	261964	1386792	189	1386790	340	-50	100	KN1
RCKan 21-0018	261934	1386726	191	1386725	340	-50	150	KN1
RCKan 21-0019	262029	1386762	189	1386760	340	-50	170	KN1
RCKan 21-0020	261978	1386746	190	1386745	340	-50	170	KN1
RCKan21-0021	261949	1386839	188	1386840	340	-50	70	KN1
RCKan 21-0022	261994	1386857	187	1386855	340	-50	50	KN1
RCKan 21-0023	262059	1386823	187	1386825	340	-50	100	KN1
RCKan 21-0024	262043	1386873	186	1386875	340	-50	70	KN1
RCKan 21-0026	261952	1386680	192	1386680	340	-50	150	KN1
RCKan 21-0027	262075	1386777	189	1386775	340	-50	150	KN1
RCKan 21-0028	261920	1386626	194	1386625	340	-50	170	KN1
RCKan 21-0029	261904	1386664	193	1386665	340	-50	100	KN1
RCKan 21-0030	261943	1386412	200	1386410	340	-50	150	KN1
RCKan 21-0031	261908	1386442	199	1386440	340	-50	170	KN1
RCKan 21-0032	261897	1386554	196	1386555	340	-50	126	KN1
RCKan 21-0033	261883	1386480	197	1386480	340	-50	150	KN1
RCKan 21-0036	261793	1386517	181	1386515	160	-50	150	KN1
RCKan 21-0037	261834	1386422	182	1386420	340	-50	150	KN1
RCKan 21-0038	261863	1386611	195	1386610	160	-55	150	KN1

Table 2: Drillhole ID of Kandiole North (Oct-Dec 2021)

Qualified Person (QP) and NI 43-101 Disclosure

Greg Isenor, P. Geo., Director for the Company, is the designated Qualified Person for this news release within the meaning of National Instrument 43-101 ("NI 43-101") and has reviewed and verified that the technical information contained herein is accurate and approves of the written disclosure of same.

About Roscan

Roscan Gold Corporation is a Canadian gold exploration company focused on the exploration and acquisition of gold properties in West Africa. The Company has assembled a significant land position of 100%-owned permits in an area of producing gold mines (including B2 Gold's Fekola Mine which lies in a contiguous property to the west of Kandiole), and major gold deposits, located both north and south of its Kandiole Project in West Mali.

For further information, please contact:

Nana Sangmuah President & CEO Tel: (902) 832-5555 Email: info@Roscan.ca

Forward Looking Statements

This news release contains forward-looking information which is not comprised of historical facts. Forward-looking information is characterized by words such as "plan", "expect", "project", "intend", "believe", "anticipate", "estimate" and other similar words, or statements that certain events or conditions "may" or "will" occur. Forward-looking information involves risks, uncertainties and other factors that could cause actual events, results, and opportunities to differ materially from those expressed or implied by such forward-looking information. Factors that could cause actual results to differ materially from such forward-looking information include, but are not limited to, changes in the state of equity and debt markets, fluctuations in commodity prices, delays in obtaining required regulatory or governmental approvals, and other risks involved in the mineral exploration and development industry, including those risks set out in the Company's management's discussion and analysis as filed under the Company's profile at www.sedar.com. Forward-looking information in this news release is based on the opinions and assumptions of management considered reasonable as of the date hereof, including that all necessary governmental and regulatory approvals will be received as and when expected. Although the Company believes that the assumptions and factors used in preparing the forward-looking information in this news release are reasonable, undue reliance should not be placed on such information. The Company disclaims any intention or obligation to update or revise any forward-looking information, other than as required by applicable securities laws.

Neither the TSX Venture Exchange nor its Regulation Services Provider (as that term is defined in the policies of the TSX Venture Exchange) accepts responsibility for the adequacy or accuracy of this release.